

Highway 12 Planning and Environmental Linkages (PEL) Study





Welcome!

Public Open House (Study Introduction)

Southern Mountain Loop
Planning and Environmental
Linkages Study

September 18, 2019:

5:30 pm to 7:30 pm

No Formal Presentation



Southern Mountain Loop Highway 12 Planning and Environmental Linkages (PEL) Study

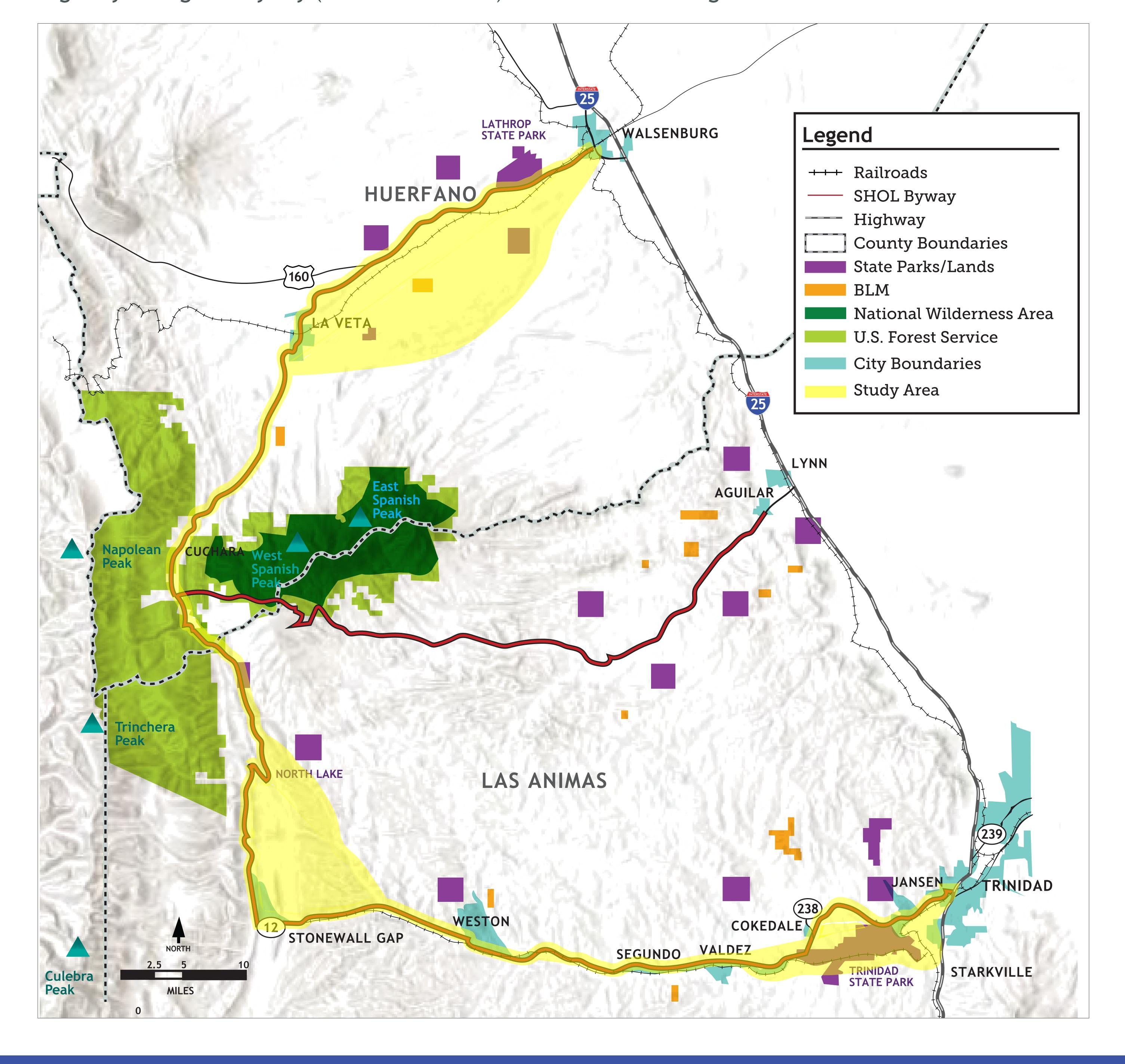




Study Background:

PURPOSE OF PROJECT

The purpose of the project is to improve safety, provide a regional and local multi-use trail, and improve connections and access to recreational facilities and communities along the Colorado Scenic Highway of Legends Byway (US 160 and SH 12) between Walsenburg and Trinidad.





Highway 12 Planning and Environmental Linkages (PEL) Study





What is a PEL Study?

- Planning-level study for transportation issues and environmental concerns along a corridor.
- Decision-making tool for "projects".
- Enables CDOT and local agencies to advance projects into next steps based on priorities and funding.

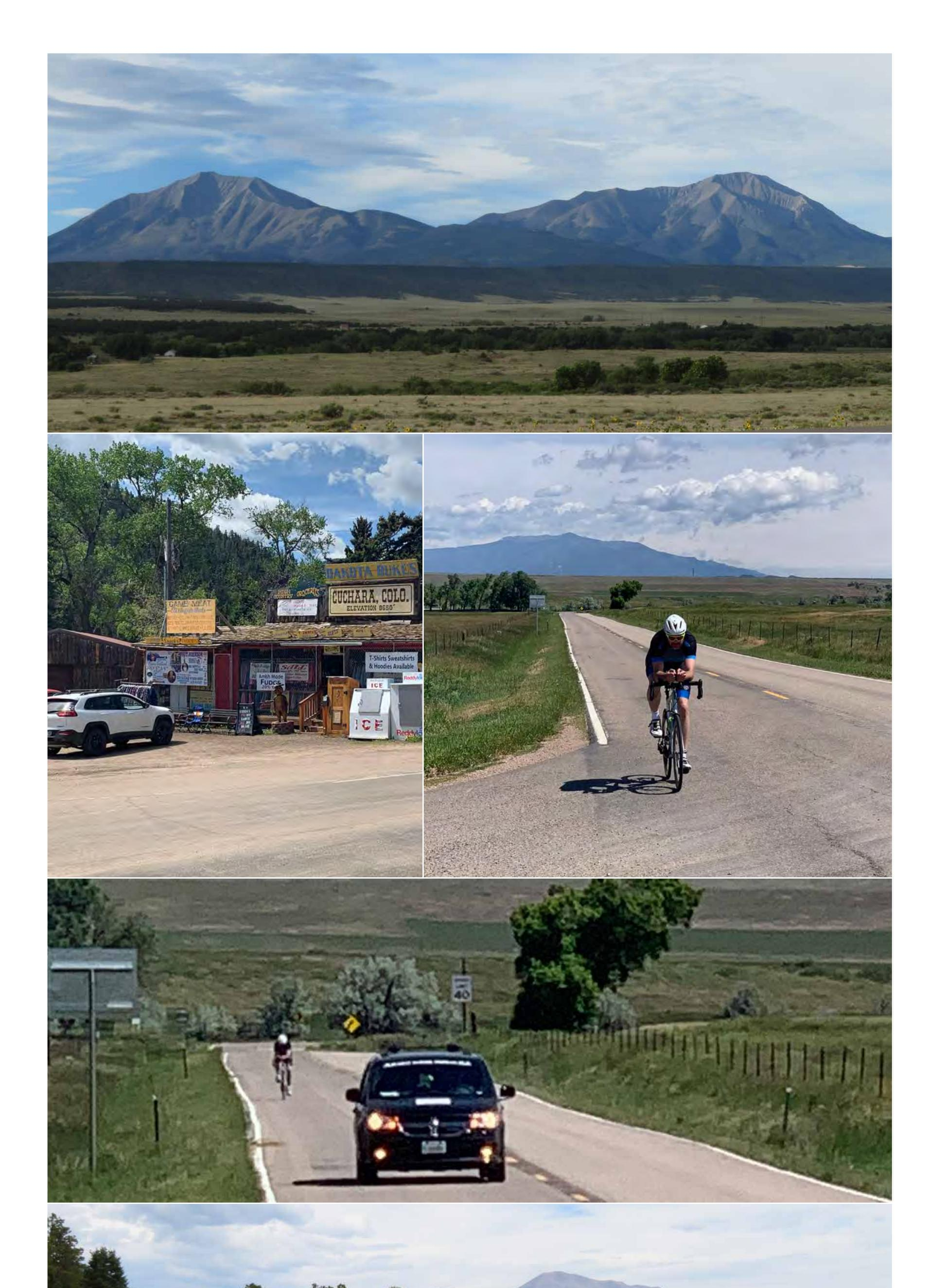
Note: Next steps would include funding, NEPA (National Environmental Policy Act) Studies, public meetings, design, and permitting, before construction of a project could begin.

Kinds of Decisions in Study

- Scope and limits of projects
- Environmental setting and issues
- Plan for implementation

Types of Analyses within Study

- Travel characteristics and demand
- Economic development and land use
- Natural and manmade environment
- Agency and public involvement





Highway 12 Planning and Environmental Linkages (PEL) Study





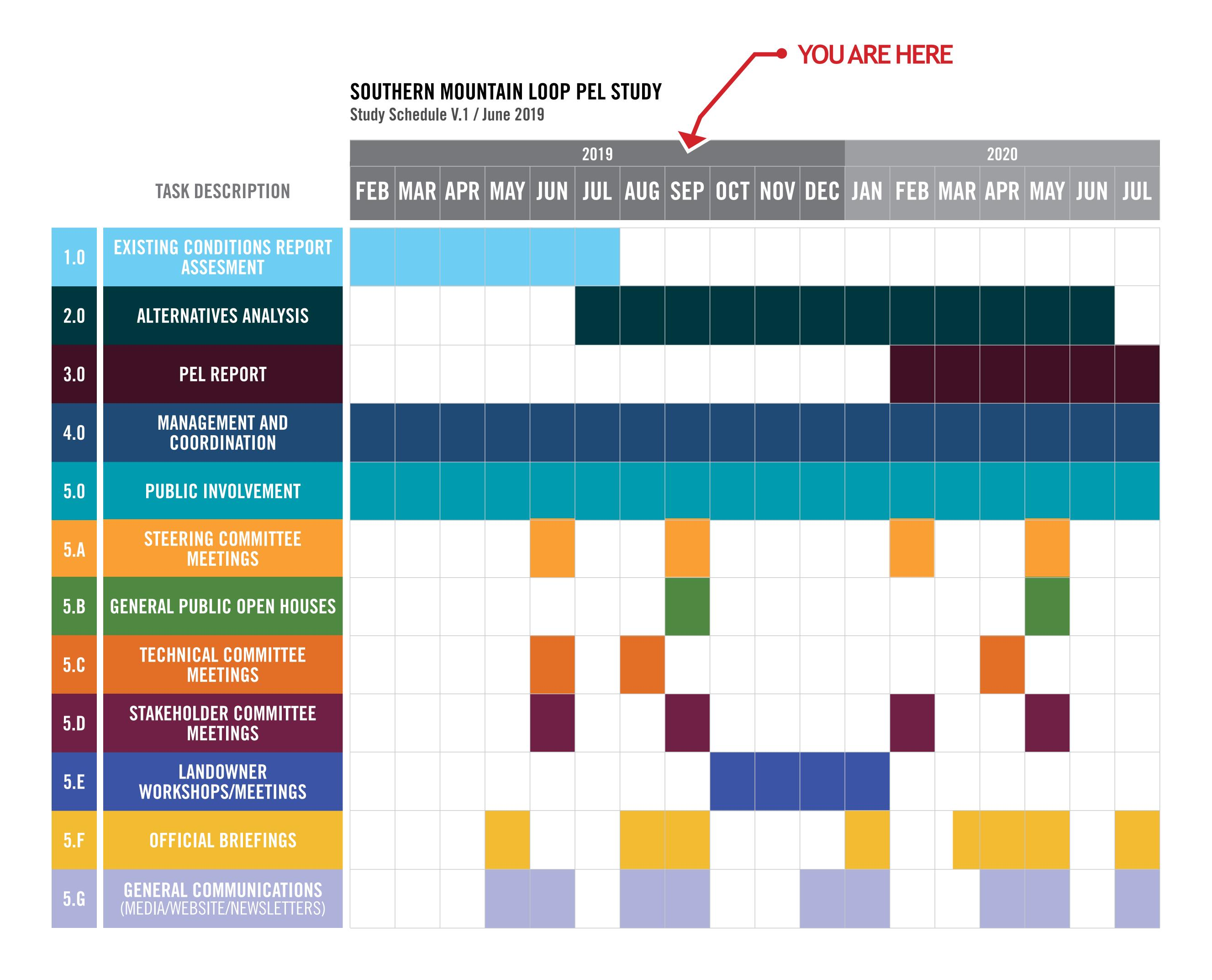
Study Process and Schedule:

Agency/Public Information

- Study Intro June/July 2019
- Existing Issues Aug/Sept 2019
- Alternatives Dec/Jan 2020
- Recommendations April/May 2020
- Implementation Plan/Report July 2020

HOW TO STAY INFORMED

- Stakeholder Meetings
- Coffee Chats
- Public Open Houses
- Project Website
- eNewsletters
- Social Media
- Press Releases
- Presentations





Highway 12 Planning and Environmental Linkages (PEL) Study



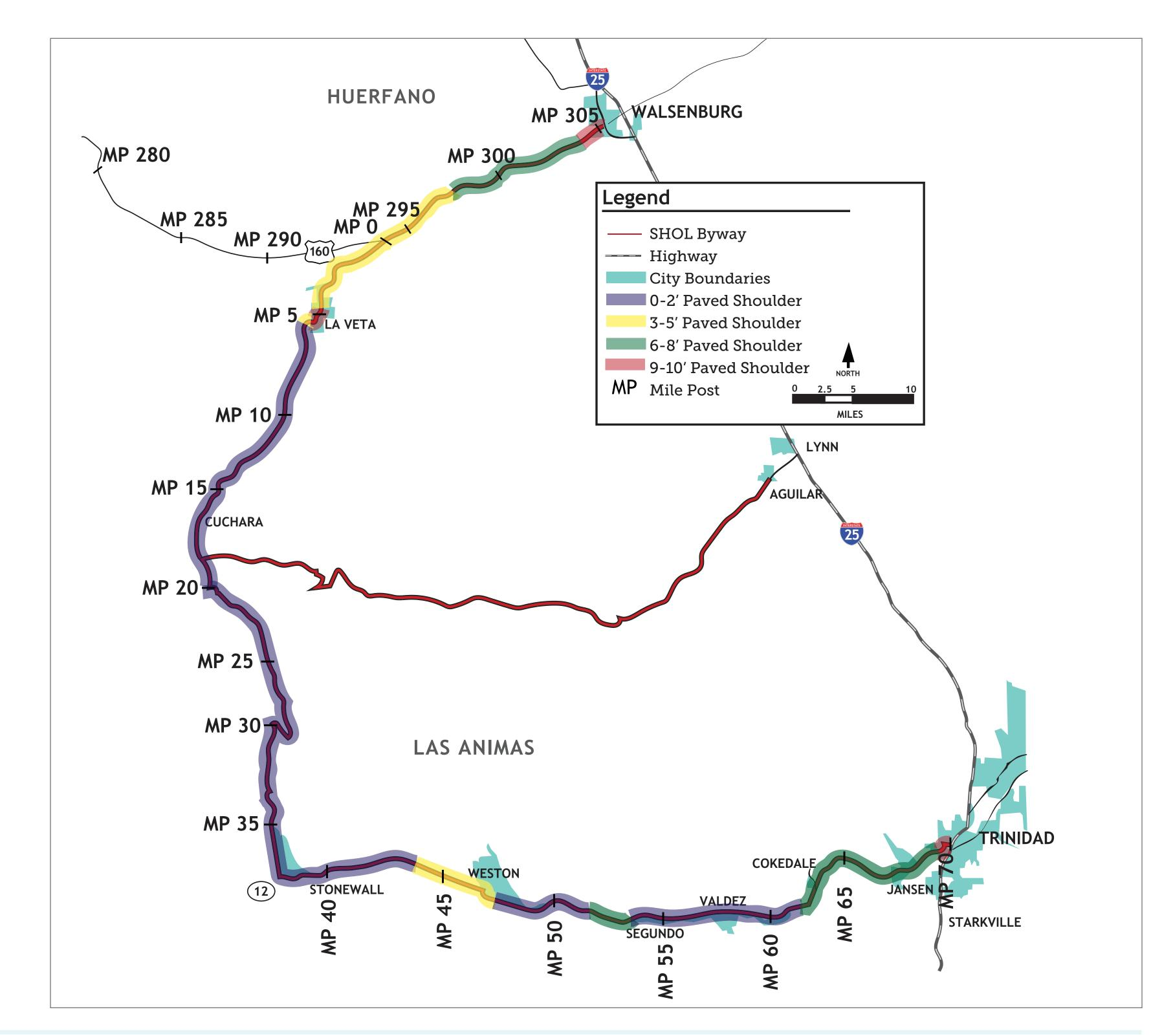


US 160 and SH 12 Traffic and Safety

1.

Roadway Section

The corridor has highly variable shoulder widths ranging from 0-feet to 10-feet

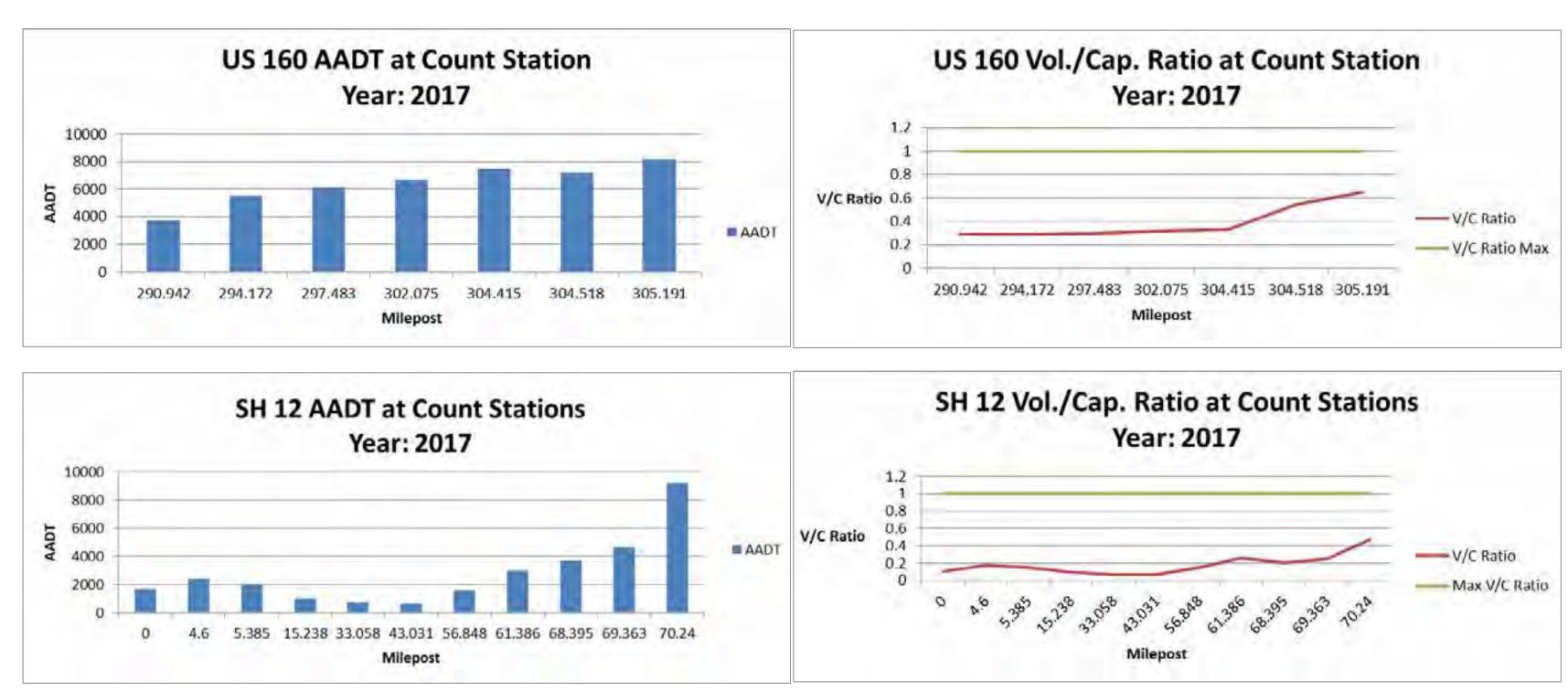


2

Traffic Volumes

Current and projected traffic volumes do not exceed roadway capacities.

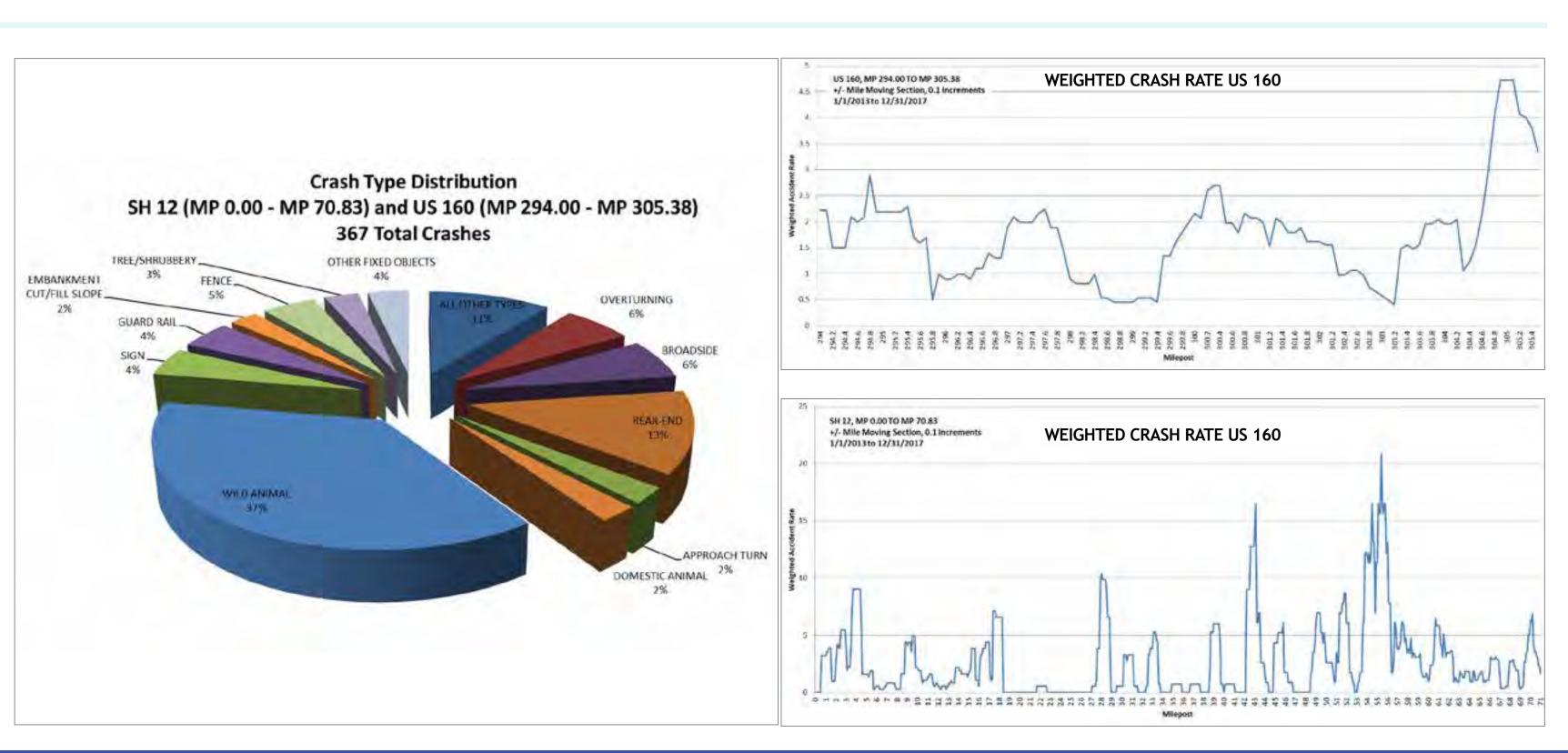
*Does not include possible future truck traffic from New Elk Mine.



3.

Crash History

Based on historical records from January 2013 through December 2017





Highway 12 Planning and Environmental Linkages (PEL) Study

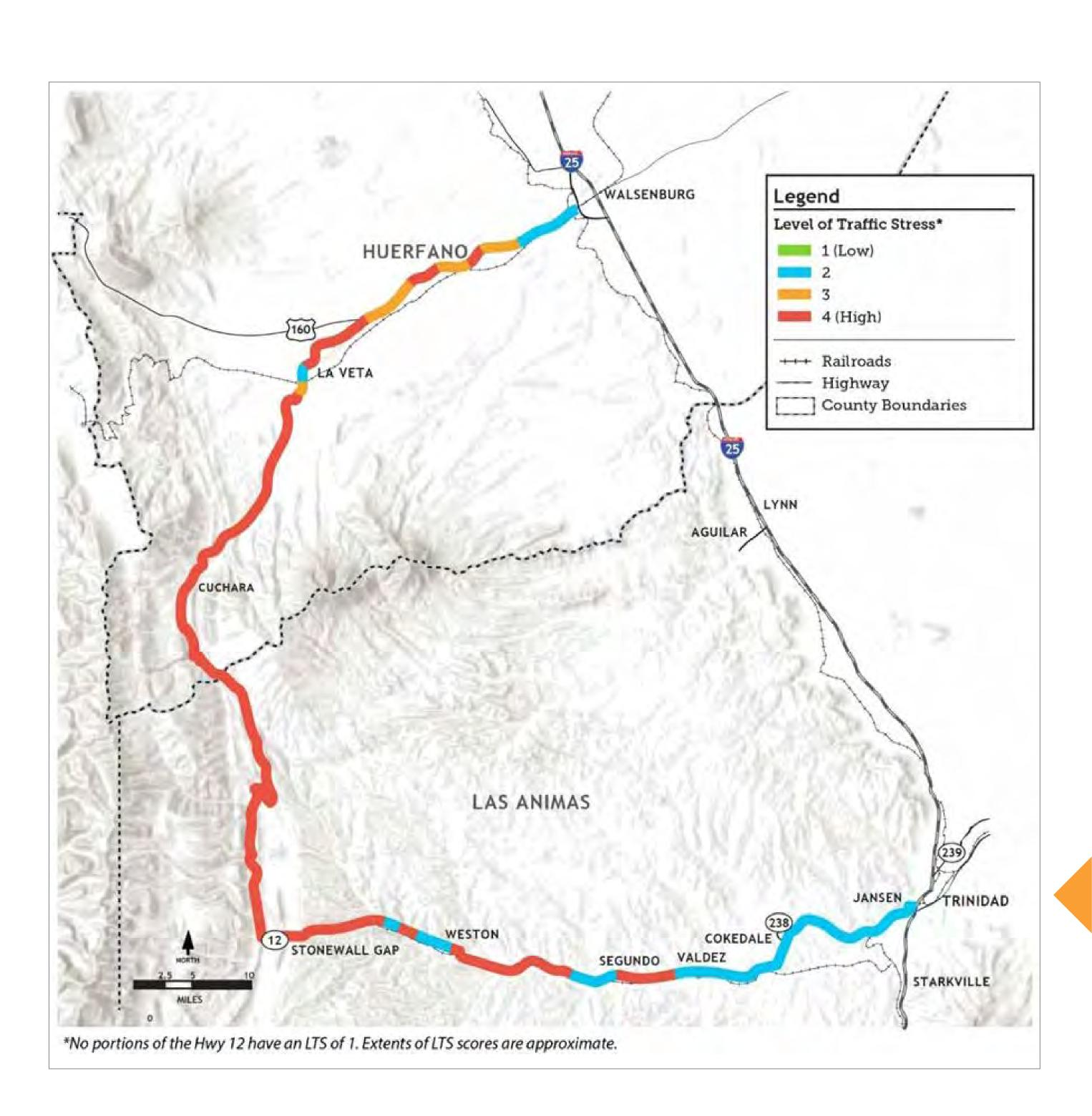


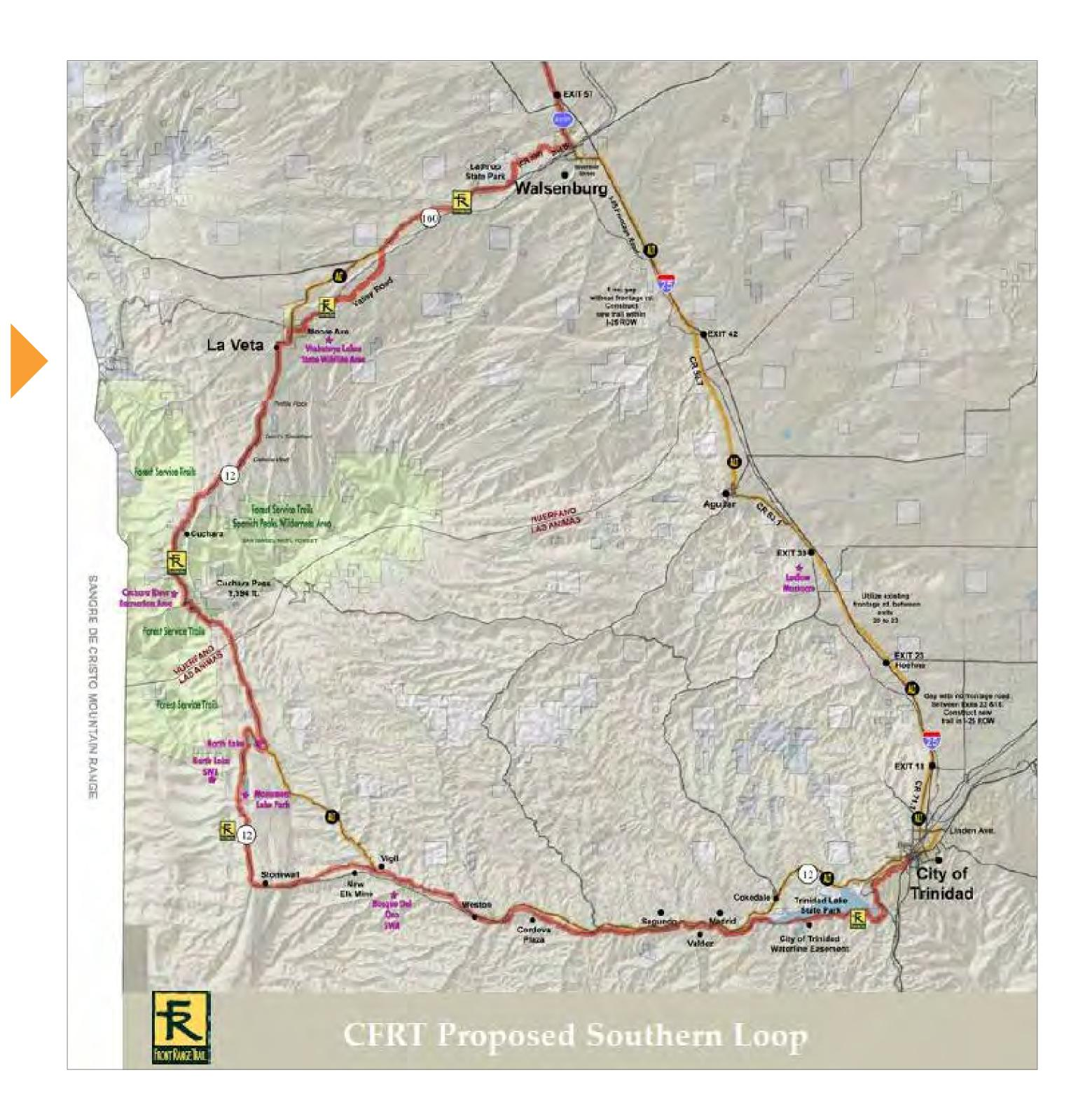


Multi-Use Trail

COLORADO FRONT RANGE TRAIL

Planned trail by Colorado Parks & Wildlife along Front Range from Wyoming to New Mexico.





LEVEL OF TRAFFIC STRESS FOR BICYCLISTS

Traffic volumes, number of lanes, pavement markings, shoulder widths, and posted speed limits affect stress levels for bicyclists.





CONNECTIONS AND ACCESS

- Local communities and resorts
- State Parks (Lathrop and Trinidad Lake)
- Trailheads and Trails
- State Wildlife Areas
 - Wahatoya
 - o North Lake
 - o Bosque del Oso
- San Isabel National Forest
- Spanish Peaks National Wilderness Area



Highway 12 Planning and Environmental Linkages (PEL) Study

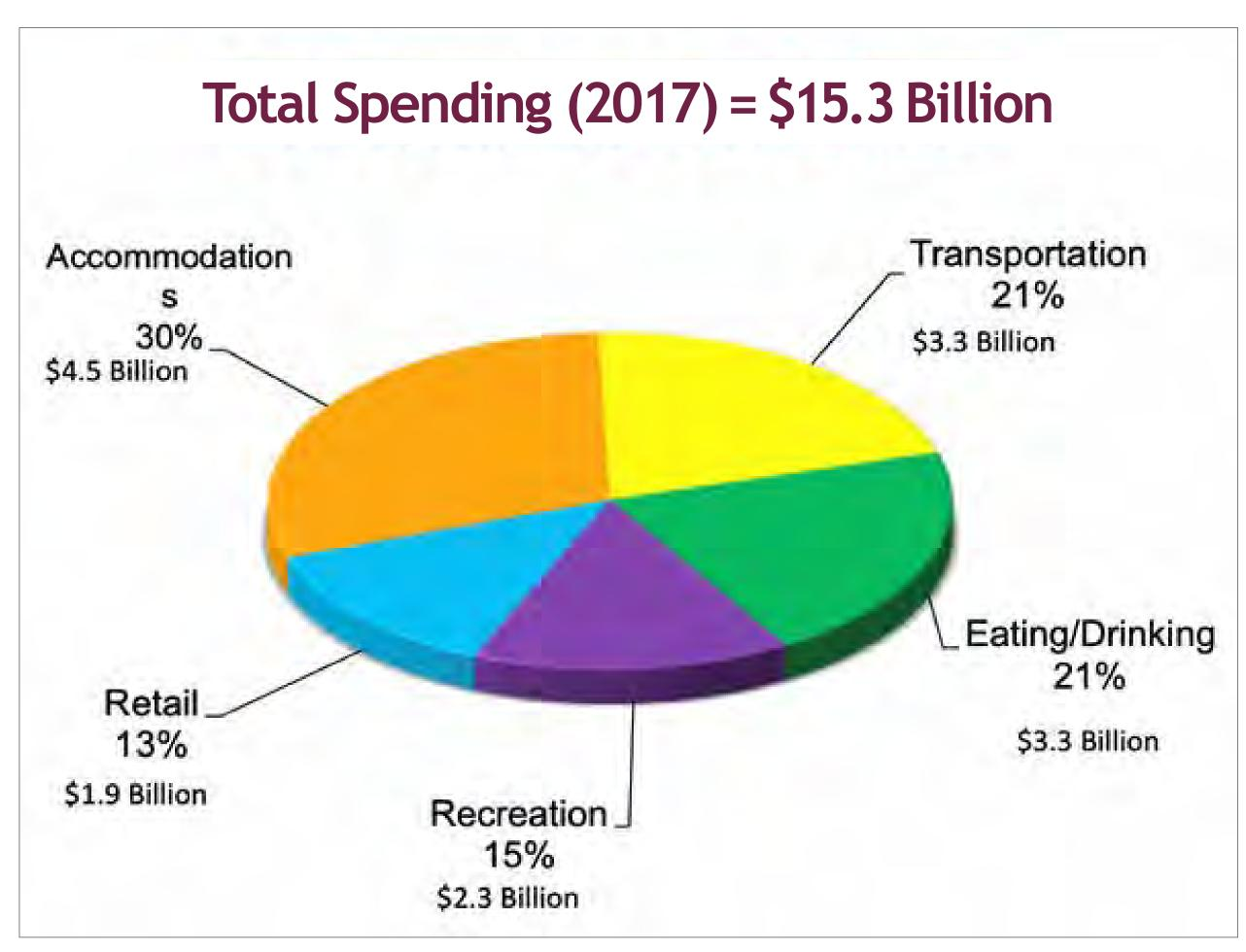


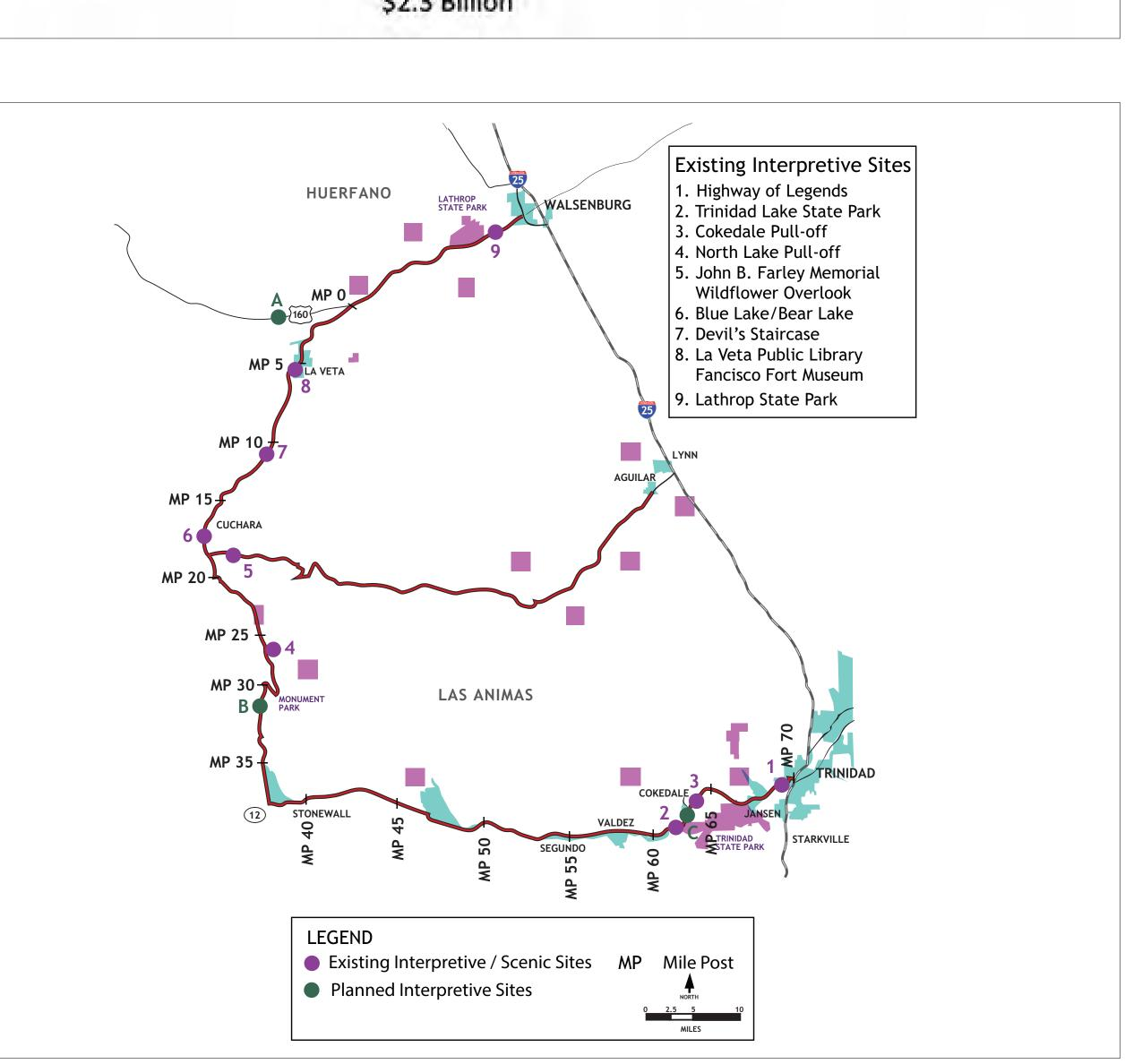


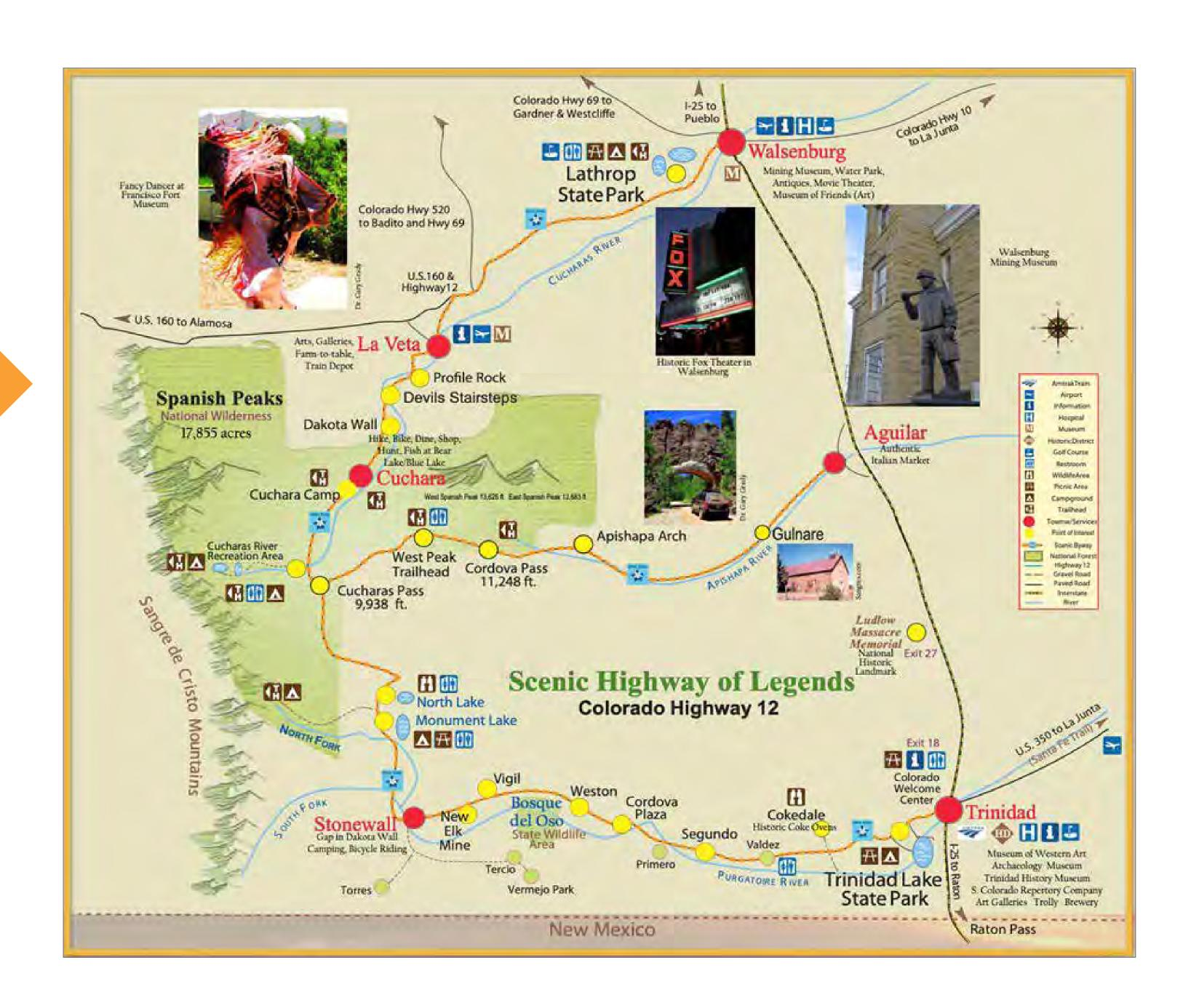
Scenic Byway Features

SCENIC HIGHWAY OF LEGENDS BYWAY

One of the first highways designated (1989) as a Colorado Scenic and Historic Byway.







IMPACT OF TOURISM IN COLORADO

Tourism is a significant contributor to the state's economy.

BYWAY INTERPRETIVE SITES

The byway includes a number of existing and planned pull-offs with interpretive signs for tourists to enjoy the surrounding scenery and learn about the area's rich history.



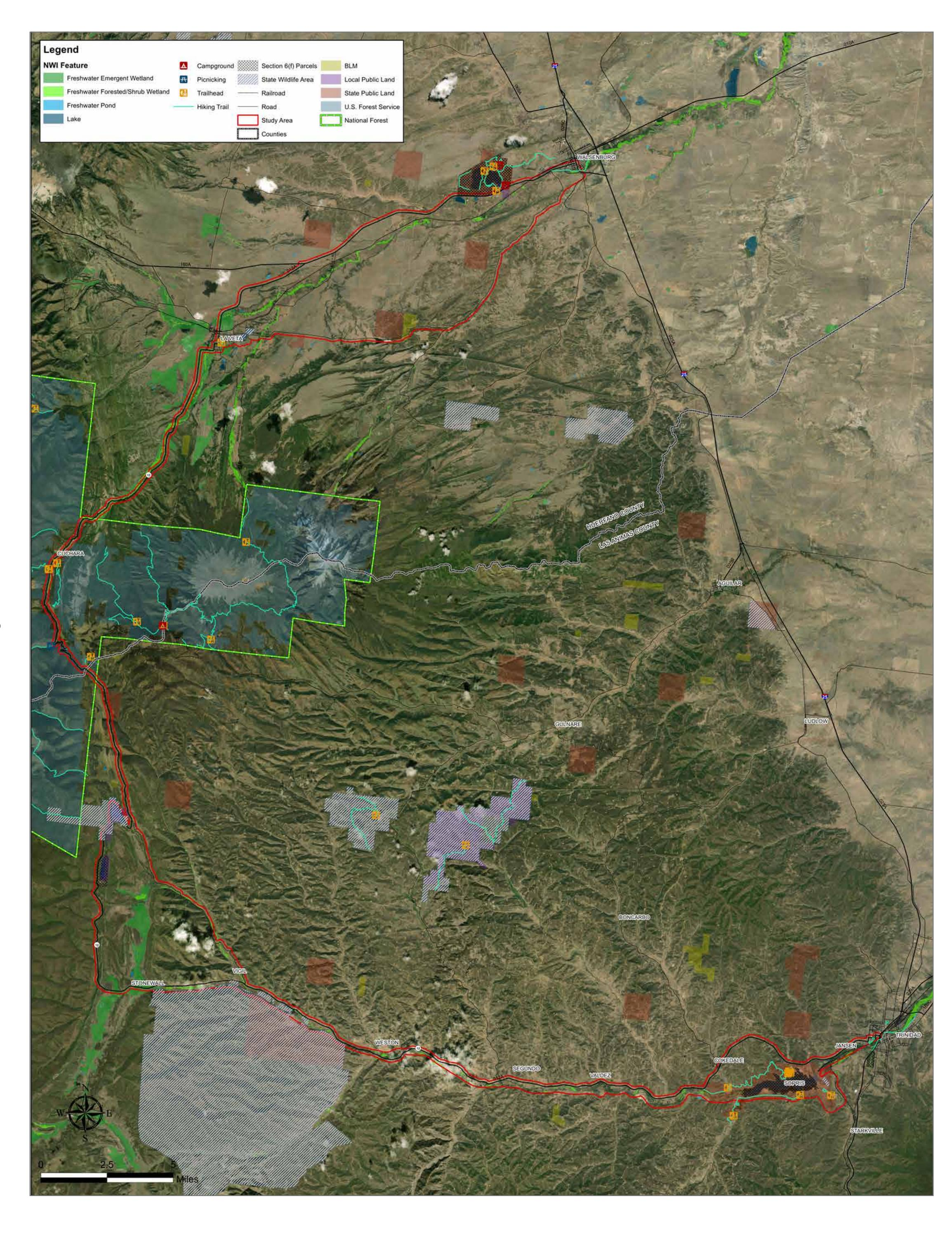
Southern Mountain Loop Highway 12 Planning and Environmental Linkages (PEL) Study





Environmental Resources

- Archaeology
- Environmental Justice
- Farmlands
- Floodplains
- Geologic Resources and Soils
- Hazardous/Solid Wastes
- Historic Resources
- Land Use and Ecoregions
- Noise
- Public Lands and Recreation Resources
- Socioeconomics
- Threatened and Endangered Species, Other Special-Status Species, and Wildlife
- Visual Resources
- Wetlands and Other Waters of the US





Highway 12 Planning and Environmental Linkages (PEL) Study





Thank you for attending!

Public Open House Southern Mountain Loop Planning and Environmental Linkages Study September 18, 2019: 5:30 pm to 7:30 pm

Comments may be provided:

- Comment form
- Email SouthernMountainLoop@gmail.com

Stay Connected:

- https://www.codot.gov/library/studies/co-12-sml-pel or
- https://www.colorado.gov/pacific/sccog
 Click on Development link to access additional information about the SML PEL Study.

Questions?

- Call: 719-427-1078
- Email: SouthernMountainLoop@gmail.com